## Mr. Dalton's Class **AP Human** Geography

Name:	
Date:	
Due Date:	
	/50pts (Standards Based)
	EXTRA CREDIT

# <u>Summer Assignment</u> <u>Parts 1 and 2</u>

The goal of this assignment is to begin to recognize physical features and locations in order to build background knowledge for areas that we will discuss throughout this school year.

You will create a series of maps, please follow all of the directions as you work through this guide. Map #1 will ONLY be Physical Features. (The World Map)

Locate the following on the map provided; you will label each country, body of water, city and region listed below. You are also required to mark and label the capitals of all of these countries listed below.

### Due date will be the first day of school

#### Part 1: Maps (25pts)

Map #1 (World Map)--(The Rest of the maps will have their own specific instructions included in the back of the packet)

North AmericaPacific OceanSt. Lawrence River Mississippi RiverSouth AmericaAtlantic OceanOhio River Missouri River Rio GrandeAustraliaIndian OceanColorado River Columbia RiverAfricaSouthern Ocean (Antarctic Ocean)Mackenzie River Mackenzie RiverEuropeArtic OceanNile River Nile RiverAsiaIndian OceanDanube River	er Land Forms (Draw/shade these all as the same m) color and label them)
Antarctica Antarc	Rocky Mountains Appalachian Mountains The Andes Mountains Atlas Mountains Sahara Desert The Great Plains Kalahari Desert Siberia Himalaya's Gobi Desert Outback Great Barrier Reef

#### Part 2: Map Vocabulary (25pts)

Define the following terms in 2-3 sentences each (minimum). These definitions should be in your own words and should be completed fully (act as if this is an exam grade)

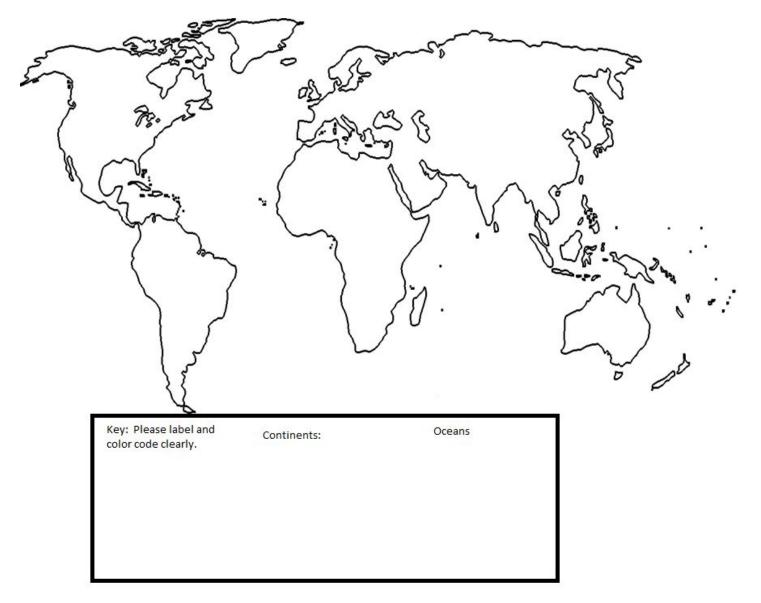
To review these terms you may join my Quizlet https://quizlet.com/join/SBNvFNtfC

DO NOT COPY MY DEFINITIONS OFF OF THE QUIZLET!!!

<u>Map</u>	Definition: A representation of an area that can show either features, cities, roads, political areas, or all of the above.
<u>Compass Rose</u>	<u>Definition</u> : A circle that shows the principal directions printed on a map or chart. A compass rose primarily depicts North as Up on a printed map.
<u>Key / Legend</u>	Definition:
<u>Latitude</u>	Definition:
<u>Longitude</u>	<u>Definition:</u>
<u>Equator</u>	Definition:

	Definition:
<u>Prime Meridian</u>	
	Definition:
Political Map	
	Definition:
<u>Physical Map</u>	
	Definition:
<u>Thematic Map</u>	
	Definition:
<u>Scale</u>	
	-
	Definition:
<u>Cartography</u>	

#### Map #1 (World Map)



<u>Map #2 (Europe)</u> - - I have provided an example of what your maps should look like. <u>You should also include a KEY with</u> colors corresponding to each country.



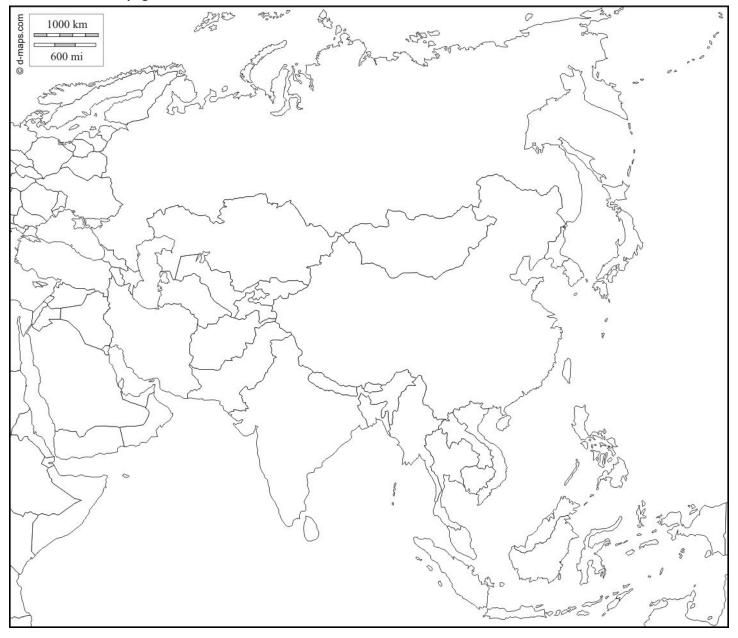
## Map #2 Europe (Label all countries in DARK PEN, and color each country a different color/pattern. Create a KEY somewhere on this page.



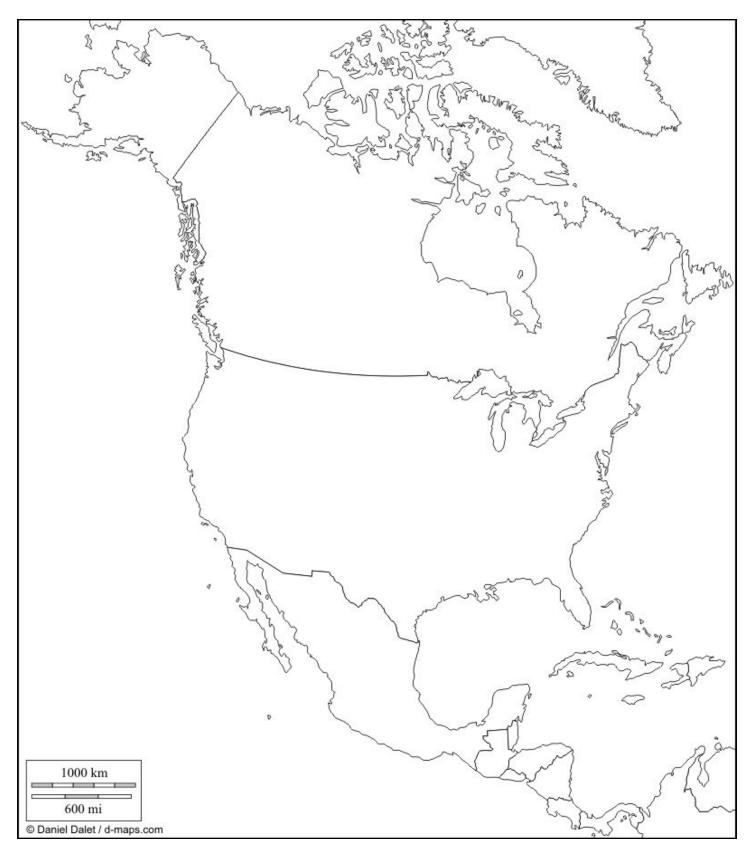
## Map #3 Africa (Label all countries in DARK PEN, and color each country a different color/pattern. Create a KEY somewhere on this page.



## Map #4 Asia (Label all countries in DARK PEN, and color each country a different color/pattern. Create a KEY somewhere on this page.



## Map #5 North America (Label all COUNTRIES, not states, in DARK PEN, and color each country a different color/pattern. Create a KEY somewhere on this page.)





Map #7 Australia and Oceania (Label all countries in DARK PEN, and color each country a different color/pattern. Create a KEY somewhere on this page.



This is a royalty free image that can be used for your personal, corporate or education projects. It can not be resold or freely distributed, if you need an editable PowerPoint or Adobe Illustrator version of this map please visit www.bjdesign.com or www.mapsfordesign.com. This text can be cropped off. © Copyright Bruce Jones Design Inc. 2011